2023-2026 Transportation Improvement Program – Amendment #6 and Program of Projects for the Lawrence Transit System

The 15-day public comment period for this TIP Amendment starts on January 16 and will end on January 31. This TIP Amendment will come before the Lawrence-Douglas County Metropolitan Planning Organization (MPO) Policy Board for approval on February 15, 2024. The TIP is a multi-year listing of federally funded and/or regionally significant transportation improvement projects. This public notice on the TIP development process satisfies the FTA's Program of Projects requirements for the Lawrence Transit System.

Approval of this TIP Amendment will include the addition and revision of costs and schedules for roadway, and bicycle/pedestrian projects. Changes to the TIP text and project tables are being made to reflect these changes and to maintain the fiscally constrained status of this document. Public comments received will be reported and considered by the MPO Policy Board where decisions pertaining to revising this document will be made prior to final approval.

The items included in this TIP Amendment can be viewed online at: www.lawrenceks.org/mpo/tip; a paper copy will be available at Lawrence City Hall Riverfront - Planning & Development Services Office (1 Riverfront Plaza, Suite 320).

Written comments may be emailed to mpo@lawrenceks.org or mailed to the Lawrence-Douglas County Metropolitan Planning Organization, PO Box 708, Lawrence, KS 66044-0708.

Summary of TIP Changes

FFY 2023 - 2026 L-DC MPO Transportation Improvement Program (TIP)

Revision Summary: Amendment 6



| TIP #: | KDOT#: | Project Name: | Project Sponsor: | Action: | Revision Description: | Total Project Cost: |
|--------|------------|--|------------------|----------|---|---------------------------|
| 701 | | 12th Street Safety Action Plan | City of Eudora | New | Supplemental Planning and Demonstration Activities in support of development of the Vision Zero Safety Action Plan for 12th Street in Eudora. | \$125 |
| 146 | | 11th St Indiana to Ohio; Louisiana - 11th to 12th Reconstruction | Lawrence | Revision | Increase 2024 Local CONST from \$2,000 to \$3,300. | \$3,450 |
| 151 | | Iowa St 23rd St to Irving Hill Rd Reconstruction MS1-00003 | Lawrence | Revision | Add 2024 Local PE of \$275, Increase Local CONST for both 2024 and 2025. | \$7,500 |
| 214 | | Wakarusa Dr. Reconstruction: Research Pkwy to 23rd St | Lawrence | Revision | Increase 2023 Local CONST from \$7,600 to \$9,700 | \$10,100 |
| 507 | | Various Lawrence Bike/Sidewalk/ADA Ramps Projects | Lawrence | Revision | Increase 2024 Local CONST from \$675 to \$700, 2025 Local CONST from \$675 to \$725, and 2026 Local CONST from \$675 to \$750. | \$5,350 |
| 516 | TE-0499-01 | Lawrence Loop Shared Use Path: Michigan St. to Sandra Shaw Park | Lawrence | Revision | Change FFY from 2022 and 2023 to 2024 | \$1,451 |
| 520 | | Lawrence Loop - Iowa Crossing | Lawrence | Revision | Revise 2023 Local PE from \$248 to \$0, 2024 Local CONST State from \$0 to \$1,500 and reduce Local to \$0, and 2924 State CONST from \$1,320 to \$1,500 | \$3,000 |
| 608 | KA-6282-01 | Signal Improvement at US24/US40/US59 near Lawrence | KDOT | Revision | Change fund source from State to Federal | \$384 |

Public Comment Period: 1/16/2024 to 1/31/2024

MPO Policy Board Approval: 02/15/2024

| G-1 FFY2023



(Includes the Program of Projects for the Lawrence Transit System)

Project Sponsor: Lawrence

TIP #: 146 **KDOT #**

Length (mi): 0.25

Project Type: Road

Date Added: Last Revised:

10/2021 01/2024

Description:

11th St (Indiana to Ohio) including concrete pavement, storm sewer, bike/ped improvements & sanitary sewer improvements at 11th/Ohio.

Louisiana St (11th to 12th St) including concrete pavement, storm sewer, bike/ped improvements.

Project 11th St. - Indiana to Ohio; Louisiana - 11th

Name: to 12th Reconstruction

Location: 11th St. - Indiana St. to Ohio St. &

Louisiana St. - 11th St. to 12th St.

Work Type: Reconstruction

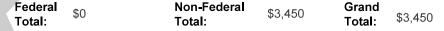
Revison History: FFY23 A6

Comments:

Street is in failing condition (PCI = 27) and poor subgrade conditions require complete reconstruction. 11th Street is a collector street and

on transit route.









FFY

2025 Local

2026 Local

2026 Local

Fund

Source

Phase

PE

PE

ROW

(Includes the Program of Projects for the Lawrence Transit System)

Project Sponsor: Lawrence

TIP #: 148

KDOT#

Length (mi): 1.50

Project Type: Road

Project Bob Billings - Kasold to Wakarusa Dr.

Name:

Location: Bob Billings - Kasold to Monterrey Way

Work Type: Reconstruction

Date Added:

Last Revised:

10/2022 01/2024

Description:

Reconstruction of Bob Billings from Kasold to Monterrey Way including new pavement, storm sewer, waterline, sidewalks and bike facility.

Revison History:

Comments:





\$0

Non-Federal Total:

\$1,100

Federal

\$0

\$0

\$0

State

\$0

\$0

\$0

Local

\$500

\$500

\$100

Grand Total:

\$1,100





(Includes the Program of Projects for the Lawrence Transit System)

Project Sponsor: Lawrence

TIP #: 151 KDOT#

Length (mi): 0.75

Project Type: Road

Date Added: Last Revised: 11/2023 01/2024

Description:

Full reconstruction of Iowa St including concrete pavement, curb and gutter, sidewalk and shared use path, storm sewer replacement, and waterline crossing replacement.

Project Iowa St 23rd St to Irving Hill Rd Name: Reconstruction MS1-00003

Location: Iowa St from 23rd St to Irving Hill Rd

Work Type: Reconstruction

Revison History: FFY23 A6

Comments:

The design will meet the City's Design Criteria for an arterial street, replace the road section in its current alignment, and will incorporate the Complete Streets Policy. Iowa St is US Hwy 59, concurrent KDOT review. KDOT CCLIP GI fund sought spring 24

| FFY | Fund Source | Phase | Federal | State | Local |
|------|----------------|-------|---------|-------|---------|
| 2023 | Local | PE | \$0 | \$0 | \$150 |
| 2024 | Local | PE | \$0 | \$0 | \$275 |
| 2024 | Local | CONST | \$0 | \$0 | \$975 |
| 2025 | Local | CONST | \$0 | \$0 | \$6,100 |



Non-Federal Total:

\$7,500

Grand Total:

\$7,500



FFY2023 TIP | G-14



(Includes the Program of Projects for the Lawrence Transit System)

Project Sponsor: Lawrence

TIP #: 214 KDOT #

Length (mi): 1.47

Project Wakarusa Dr. Reconstruction: Research

Name: Pkwy to 23rd St

Work Type: Reconstruction

Revison History: FFY23 A6

Location: Wakarusa: Research Pkwy to 23rd St

| FFY | Fund Source | Phase | Federa | I State | Local |
|------|----------------|-------|--------|---------|---------|
| 2021 | Local | PE | \$0 | \$0 | \$400 |
| 2023 | Local | CONST | \$0 | \$0 | \$9,700 |

Project Type: Road

Last Revised:

Date Added: 01/2024

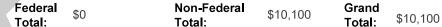
02/2024

Description:

Reconstruction of street will include subgrade treatment, surfacing, storm sewer, geometric improvements, and multimodal facilities.

Comments:

Extend project limits from 18th St to 23rd St.



FFY2023 TIP



(Includes the Program of Projects for the Lawrence Transit System)

Project Sponsor: Lawrence

TIP #: 507 **KDOT #**

Length (mi): 0.00

Project Type: Pedestrian & Bicycle

Date Added: Last Revised: 10/2018 01/2024

Description:

Pedestrian, Bicycle, & ADA ramp projects throughout Lawrence including in EJ areas. Community Development Block Grant (CDBG) is a HUD program administered by the Lawrence Development Services Dept. The City is allocated a % of CDBG funding each year.

Project Various Lawrence Bike/Sidewalk/ADA

Name: Ramps Projects

Location: Lawrence

Work Type: Pedestrian & Bicycle Work

Revison History: FFY23 A6

Comments:

The CDBG is an estimate of anticipated funding. CONST funding may be used for additional work tasks. Local funding for ADA ramps at \$325k/yr & Bike/Ped Program at \$675k/yr. Local funding matching TA project specific funding will be listed separately.

| FFY | Fund Source | Phase | Federal | State | Local |
|------|----------------|-------|---------|-------|-------|
| 2023 | CDBG | CONST | \$300 | \$0 | \$0 |
| 2023 | Local | CONST | \$0 | \$0 | \$675 |
| 2023 | Local | CONST | \$0 | \$0 | \$325 |
| 2024 | CDBG | CONST | \$300 | \$0 | \$0 |
| 2024 | Local | CONST | \$0 | \$0 | \$700 |
| 2024 | Local | CONST | \$0 | \$0 | \$325 |
| 2025 | CDGB | Const | \$300 | \$0 | \$0 |
| 2025 | Local | CONST | \$0 | \$0 | \$725 |
| 2025 | Local | CONST | \$0 | \$0 | \$325 |
| 2026 | CDGB | Const | \$300 | \$0 | \$0 |
| 2026 | Local | CONST | \$0 | \$0 | \$750 |
| 2026 | Local | CONST | \$0 | \$0 | \$325 |
| | | | | | |

Federal \$1,200 Non-Federal \$4,150 Grand Total: \$5,350



FFY2023 TIP | G-47



(Includes the Program of Projects for the Lawrence Transit System)

Project Sponsor: Lawrence

TIP #: 516 **KDOT #** TE-0499-01

Length (mi): 0.47

Project Lawrence Loop Shared Use Path: Name: Michigan St. to Sandra Shaw Park

Location: Begins at Michigan St., 1/2 mile north of

W 2nd St., ends at Sandra Shaw Park

Work Type: Pedestrian & Bicycle Work **Project Type:** Transportation Alternative

Date Added: Last Revised:

4/2021 02/2024

Description: Design and construction of 10' shared

use path.

Revison History: FFY23 A6

Comments:

KDOT TA project, FY23:80% construction match

| Fund FFY Source | Phase | Federal | State | Local |
|--------------------|-------|---------|-------|-------|
| 2021 Local | PE | \$0 | \$0 | \$150 |
| 2024 Local | ROW | \$0 | \$0 | \$525 |
| 2024 Local | CONST | \$0 | \$0 | \$193 |
| 2024 TA | CONST | \$773 | \$0 | \$0 |



Non-Federal Total:

Grand \$868 Total:

\$1,641

FFY2023 TIP | G-53



(Includes the Program of Projects for the Lawrence Transit System)

Project Sponsor: Lawrence

TIP #: 520 **KDOT #**

Length (mi): 0.03

Project Lawrence Loop - Iowa Crossing

Name:

Location: Iowa Street at K10

Work Type: Pedestrian & Bicycle Work

Date Added: Last Revised:

10/2022 02/2024

Project Type: Pedestrian/Bicycle

Description:

Construct a grade-separated crossing for the Lawrence Loop Trail at Iowa Street. Currently, non-motorized users of the Lawrence Loop cross five lanes of vehicular traffic on Iowa Street (US Highway 59) to continue on the trail.

sed: Revison History: FFY23A6

Comments:

This project is the third highest scoring bike project in the Non-motorized Projects Prioritization Policy and would significantly improve safety at this highly

utilized trail crossing.



Federal \$0 Non-Federal \$3,330 Grand Total:



\$3,330



(Includes the Program of Projects for the Lawrence Transit System)

Project Sponsor: KDOT

TIP #: 608 **KDOT #** KA-6282-01

Length (mi): 0.00

Project Type: ITS

Last Revised:

10/2022 01/2024

Description:

Date Added:

Upgrade traffic signals to LED with battery backup, adding flashing yellow arrow to permissive lefts and install retroreflective backplates

Project Signal Improvement at US24/US40/US59

Name: near Lawrence

Work Type: Signal

Location: US24/US40/US59 intersection 394,324 -

394.325


Revison History: FFY23 A6

Comments:

Revised letting date from October 2022 to May 2023. U.S. 24/ U.S. 40/U.S. 59 intersection located

north of Lawrence





FFY2023 TIP

| G-64

Grand

Total:

\$186



(Includes the Program of Projects for the Lawrence Transit System)

Project Sponsor: City of Eudora

TIP #: 701 **KDOT #**

Length (mi): 1.00

Project Type: Safety Work Type: Safety Planning

Date Added: Last Revised: 01/2024 02/2024

Description:

Supplemental Planning and Demonstration Activities in support of development of the Vision Zero Safety Action Plan for 12th Street in Eudora. **Project** 12th Street Safety Action Plan **Name**:

Location: Eudora, 12th Street from Tall Grass
Drive to Winchester Road

Revison History: FFY23 A6

Comments:

This scope of this project is planning and demonstration activities to enhance the safety of motorized and non-motorized users of 12th Street, the predominant east-west minor collector in Eudora.

Fund Phase Federal **State** Local **FFY** Source OTHER 2023 NHPP \$100 \$0 \$0 OTHER 2023 State \$0 \$18 \$0 2023 Local OTHER \$0 \$0 \$7

Federal \$100 Non-Federal \$25 Total:

Grand Total:

\$125

FFY2023 TIP

Demonstration of Fiscal Constraint

TIPs are required to have a four year fiscally constrained program of projects. Fiscally constrained means enough financial resources are available to fund projects listed in the TIP. Fiscal constraint also makes good sense.

The MPO accounts for O&M expenditures "Off the Top" from available funding before projects are programmed (Table 8). This ensures there is enough funding to operate, maintain, and preserve the existing transportation system (including roads, bridges, and transit services), which is a high priority of T2040.

Table 8: Funding Available for Projects after Accounting for all O&M Expenditures (in \$1,000s)

| Subtracting O&M "Off the Top" (in thousands) | | | | | | | | | | |
|--|----------|---------|----------|---------|----------|---------|----------|---------|----|---------|
| | FFY 2023 | | FFY 2024 | | FFY 2025 | | FFY 2026 | | | Total |
| Anticipated Funding | \$ | 155,623 | \$ | 290,359 | \$ | 206,254 | \$ | 123,167 | \$ | 775,404 |
| Anticipated O&M Expenditures | \$ | 29,839 | \$ | 27,818 | \$ | 28,412 | \$ | 30,487 | \$ | 116,556 |
| Funding Available for Projects | \$ | 125,785 | \$ | 262,542 | \$ | 177,841 | \$ | 92,680 | \$ | 658,848 |

This TIP document provides realistic cost and funding estimates for improvement projects in the first two years of the fiscal constraint period (2023 and 2024). Predicting the revenues which will be available and costs for projects in the second half of that period (2025 and 2026) are a more speculative exercise.

Financial data was collected as part of development of Transportation 2050. The Funding Summary in Table 9 shows the level of projected funding from reasonable sources and the total level of project funding programmed in this TIP are balanced and this TIP is fiscally constrained. The fiscal breakdown by funding source for all roadway and transit projects listed in the 2023-2026 TIP are shown in the table. The projects are shown by year and funding source.

FFY2023 TIP | 19

Table 9: Funding Summary (in \$1,000s)

| | Ant | icipa | ated Funding (| in t | nousands) | | | |
|-----------------|------------------|-------|----------------|------|-----------|---------------|--------------|---------------|
| | Funding Source | | FFY 2023 | I | FFY 2024 | FFY 2025 | FFY 2026 | Total |
| | Federal | \$ | 10,317 | \$ | 10,603 | \$ 6,691 | \$ 7,805 | \$ 35,416 |
| Transit | State | \$ | 3,920 | \$ | 2,221 | \$ 2,222 | \$ 2,222 | \$ 10,584 |
| Ta | Local | \$ | 23,979 | \$ | 10,691 | \$ 11,891 | \$ 11,234 | \$ 57,794 |
| . ± | Federal | \$ | 5,079 | \$ | 5,489 | \$ 35,354 | \$ 3,768 | \$ 49,690 |
| Non- Transit | State | \$ | 37,847 | \$ | 194,867 | \$ 84,756 | \$ 38,733 | \$ 356,202 |
| 2 <u>F</u> | Local | \$ | 44,643 | \$ | 38,673 | \$ 36,928 | \$ 28,917 | \$ 149,161 |
| | Transit Total | \$ | 38,215 | \$ | 23,514 | \$ 20,804 | \$ 21,261 | \$ 103,794 |
| N | on-Transit Total | \$ | 87,569 | \$ | 239,028 | \$ 157,037 | \$ 71,419 | \$ 555,054 |
| | Grand Total | \$ | 125,785 | \$ | 262,542 | \$ 177,841 | \$ 92,680 | \$ 658,848 |

Anticipated funding is based on the revenue assumptions being prepared for Transportation 2050 and information provided by jurisdictions. Local transit funds include KU on Wheels funding. 1.5% growth is applied to the funding and the 2017 Lawrence sales tax referendum (funds roads/infrastructure and transit service) is assumed to be renewed thru 2050 for these projections. Advanced Construction Conversion converts state funding to federal funding.

| | Estin | nated Expenditur | es by \ | ear and Fu | ındi | ng Source (| (in t | thousands) | | | | | |
|-------------|----------------------|------------------|---------|------------|------|-------------|-------|------------|----|---------|---------|----------|--|
| | Funding Source | | FF | Y 2023 | F | FY 2024 | | FFY 2025 | F | FY 2026 | 5 Total | | |
| | s | FTA 5307 | \$ | 7,176 | \$ | 4,606 | \$ | 5,067 | \$ | 5,574 | \$ | 22,423 | |
| | pun | FTA 5304 | \$ | - | \$ | 120 | \$ | - | \$ | - | \$ | 120 | |
| <u></u> | al F | FTA 5310 | \$ | 122 | \$ | 122 | \$ | - | \$ | - | \$ | 244 | |
| Transit | Federal Funds | FTA 5311 | \$ | - | \$ | - | \$ | - | \$ | - | \$ | - | |
| F | Fe | FTA 5339 | \$ | 2,706 | \$ | 273 | \$ | 1,624 | \$ | - | \$ | 4,603 | |
| | Stat | te-PT | \$ | 1,155 | \$ | 1,155 | \$ | 1,155 | \$ | 1,155 | \$ | 4,620 | |
| | Lo | ocal | \$ | 15,746 | \$ | 10,196 | \$ | 10,760 | \$ | 10,914 | \$ | 47,616 | |
| | | CDBG | \$ | 300 | \$ | 300 | \$ | 300 | \$ | 300 | \$ | 1,200 | |
| | spi | HRRR | \$ | - | \$ | - | \$ | - | \$ | - | \$ | - | |
| | Federal Funds | HSIP | \$ | 1,673 | \$ | 500 | \$ | - | \$ | - | \$ | 2,173 | |
| | eral | NHPP | \$ | - | \$ | - | \$ | 13,739 | \$ | - | \$ | 13,739 | |
| # | Fed | STP | \$ | - | \$ | - | \$ | - | \$ | - | \$ | - | |
| ans | _ | TA | \$ | 727 | \$ | 3,331 | \$ | - | \$ | - | \$ | 4,058 | |
| Non-Transit | | CRP | \$ | 468 | \$ | - | \$ | - | \$ | - | \$ | 468 | |
| 8 | | SS4A | \$ | 260 | \$ | - | \$ | - | \$ | - | \$ | 260 | |
| | | NII | \$ | - | \$ | 1,358 | \$ | 1,446 | \$ | - | \$ | 2,804 | |
| | State | | \$ | 21,958 | \$ | 194,866 | \$ | 84,756 | \$ | 3,000 | \$ | 304,580 | |
| | State AC Conversion* | | \$ | (500) | \$ | (500) | \$ | (13,739) | \$ | - | \$ | (14,739) | |
| | Lo | ocal | \$ | 12,244 | \$ | 14,287 | \$ | 10,549 | \$ | 6,649 | \$ | 43,729 | |
| | | Transit Total | \$ | 26,905 | \$ | 16,472 | \$ | 18,606 | \$ | 17,643 | \$ | 79,626 | |
| | Noi | n-Transit Total | \$ | 37,630 | \$ | 214,642 | \$ | 110,790 | \$ | 9,949 | \$ | 373,011 | |
| | | Grand Total | \$ | 64,535 | \$ | 231,114 | \$ | 129,396 | \$ | 27,592 | \$ | 452,637 | |

^{*}State AC Conversions are negative because the State is receiving federal reimbursement for funds spent in previous years (as noted in the project listing).

FFY2023 TIP | 20

^{**} While CDBG funding is not required to be in this TIP, it is part of #507 which includes various bike/sidewalk/ADA ramps projects in Lawrence.