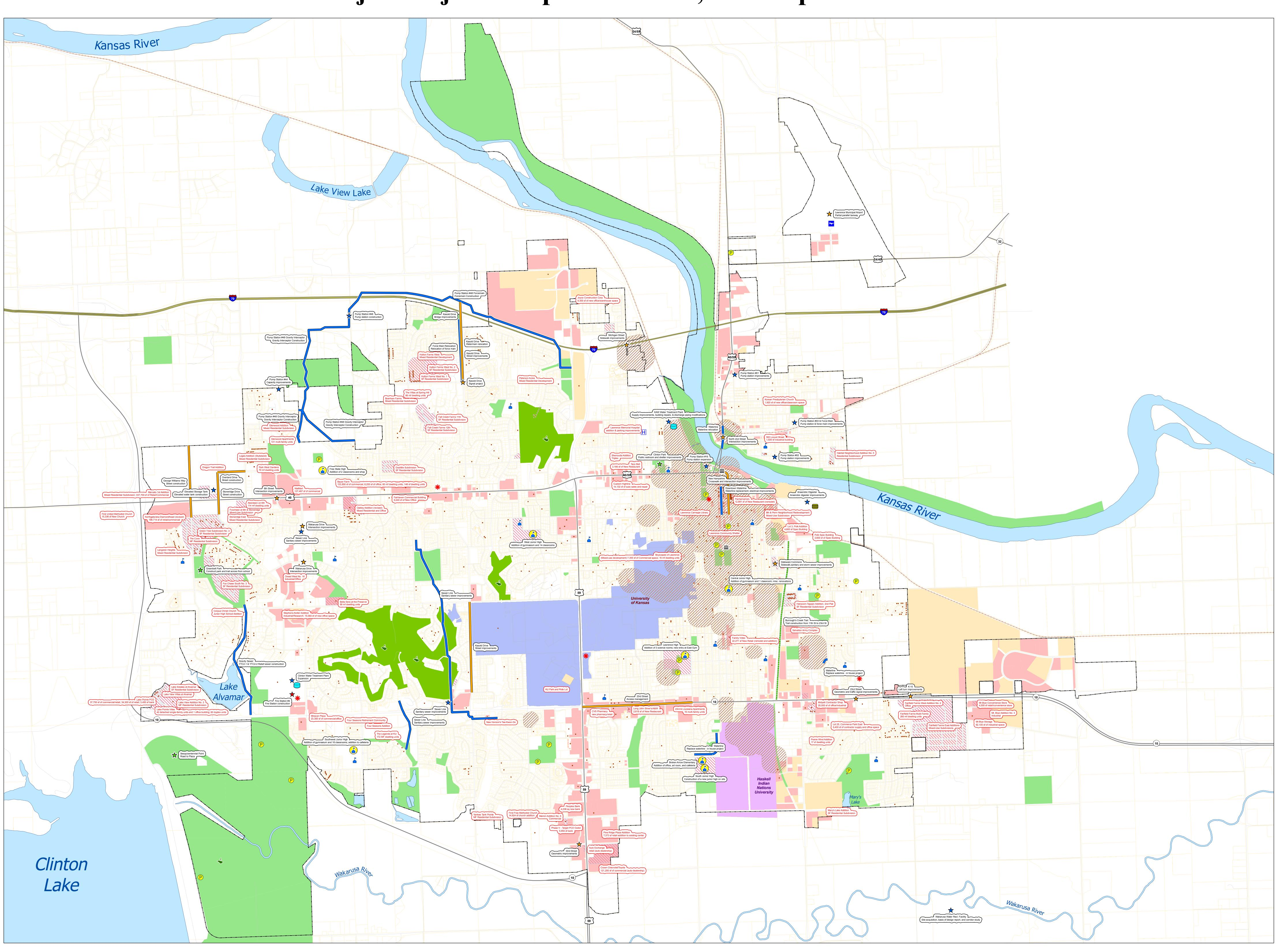
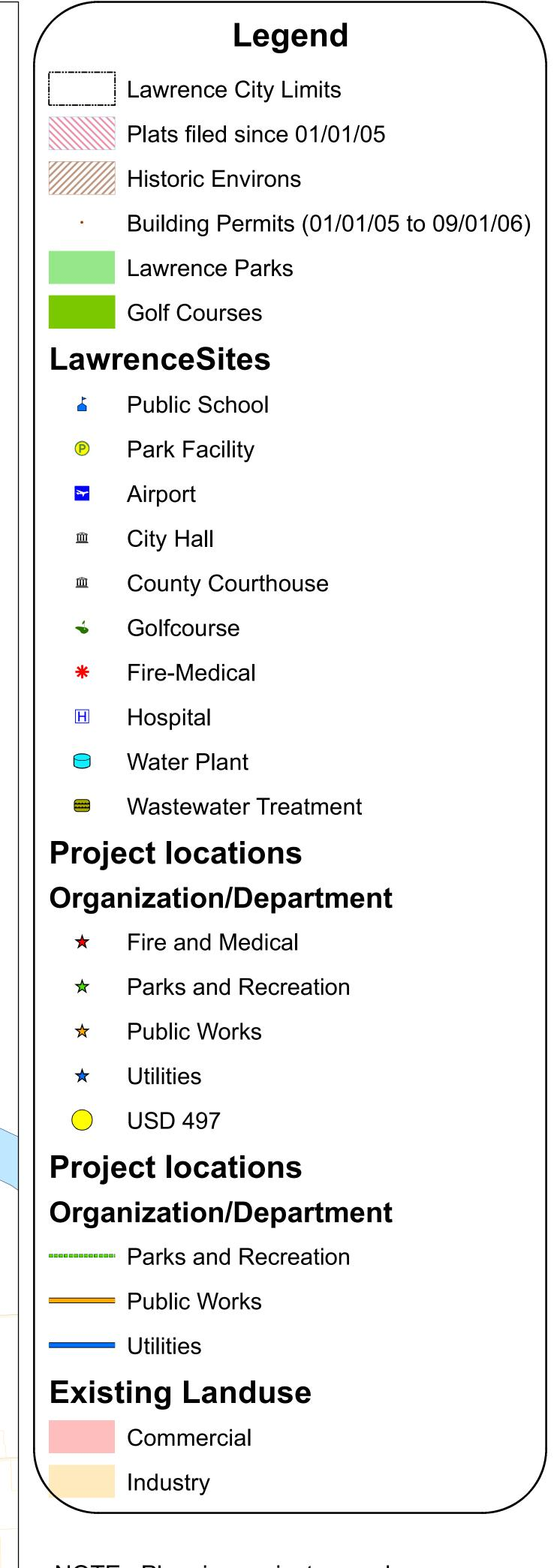
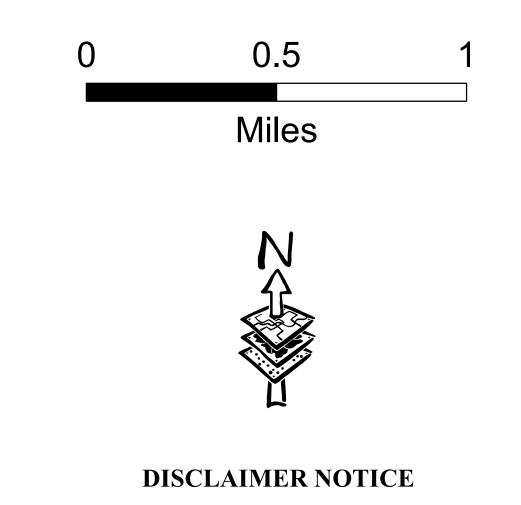
Major Projects Map - Lawrence, KS - September 2006





NOTE: Planning projects are shown as red outlines with a red-text description. Project locations are approximated by labels and reflect a timeframe of January 1, 2005 to present.



The map is provided "as is" without warranty or any representation of accuracy, timeliness or completeness. The burden for determining accuracy, completeness, timeliness, merchantability and fitness for or the appropriateness for use rests solely on the requester. The City of Lawrence makes no warranties, express or implied, as to the use of the map. There are no implied warranties of merchantability or fitness for a particular purpose. The requester acknowledges and accepts the limitations of the map, including the fact that the map is dynamic and is in a constant state of maintenance, correction and update.

